SCIAMACHY Measurements of tropospheric SO₂

A. Richter, F. Wittrock, and J. P. Burrows Institute of Environmental Physics/Remote Sensing, University of Bremen, FB 1, P.O. Box 330440, D-28334 Bremen, Germany Email: Andreas.Richter@iup.physik.uni-bremen.de


UP 15.12

Introduction

In the last years, more and more measurements of atmospheric species from space have become available. The Global Ozone Monitoring Experiment (GOME) launched on ERS-2 in April 1995 has been one of the most successful instruments of this kind. Although primarily designed to deliver total ozone columns, measurements from the GOME instrument have been used to determine columns of NO₂, BrO, OCIO, SO₂, HCHO, H₂O and also vertical profiles of O_3 .

In March 2002, the SCanning Imaging Absorption spectroMeter for Atmospheric CHartographY (SCIAMACHY) was launched on board of ENVISAT. This instrument is in many respects an extended version of GOME, providing better spatial resolution, a wavelength range that extends into the NIR and most importantly the ability to measure alternatingly vertical profiles in the stratosphere and nadir columns. In this poster, global tropospheric SO₂ columns derived from SCIAMACHY nadir measurements are presented, some aspects of the sensitivity of the measurements are discussed and illustrated for the eruption of the Sierra Negra volcano in October 2005.

SCIAMACHY Instrument



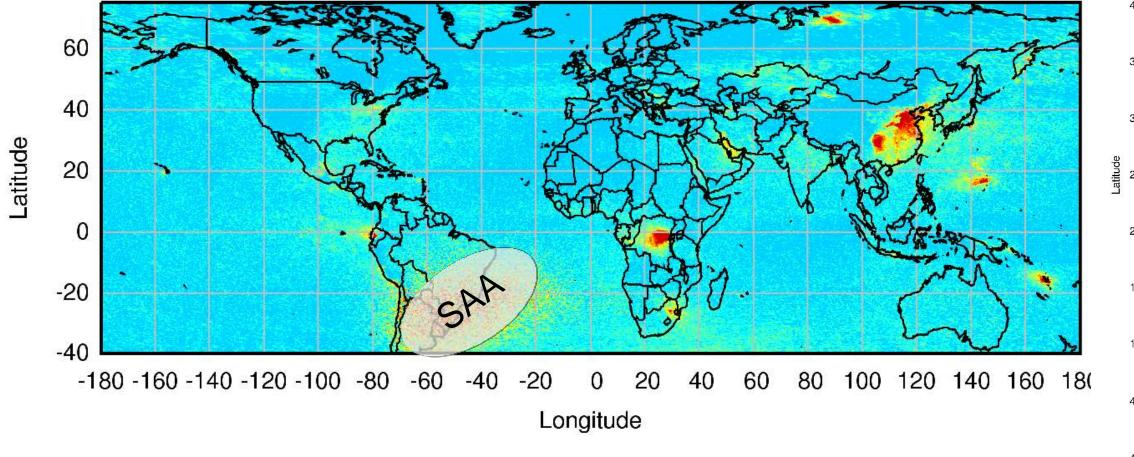
The SCIAMACHY instrument is a 8 channel grating spectrometer measuring in nadir, limb, and occultation (both solar and lunar) geometries. SCIAMACHY covers the spectral region from 220 to 2400 nm with a spectral resolution of 0.25 nm in the UV, 0.4 nm in the visible and less in the NIR. The size of the nadir ground-pixels depends on wavelength range and solar elevation and can be as small as 30 x 30 km². The instrument was launched on ENVISAT in a sun-synchronuous orbit on March 1st, 2002 and is in nominal operation since August 2002.

Using the Differential Optical Absorption Spectroscopy (DOAS) technique, a number of atmospheric trace gases can be retrieved from the spectra, including O₃, NO₂, BrO, OCIO, SO₂, HCHO, and H₂O. In the absence of clouds, a large part of the photons observed by SCIAMACHY in the nadir have penetrated down to the troposphere, and global maps of tropospheric concentration fields can be derived from the measurements.

Compared to GOME, the SCIAMACHY instrument has improved spatial resolution and the ability to measure stratospheric profiles. At the same time, nadir coverage is reduced by a factor of two as result of the time sharing between nadir and profile measurements.

SO₂ - The Global Picture

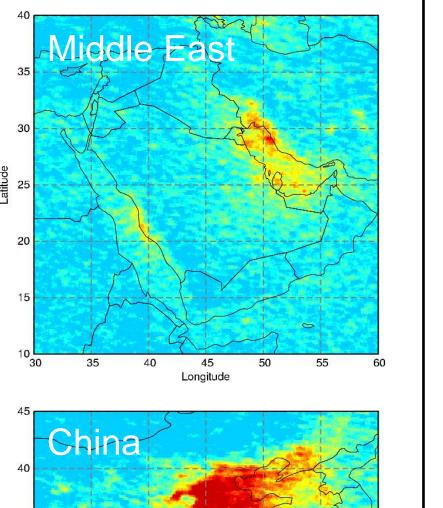
SCIAMACHY SO₂ 2003 - 2005

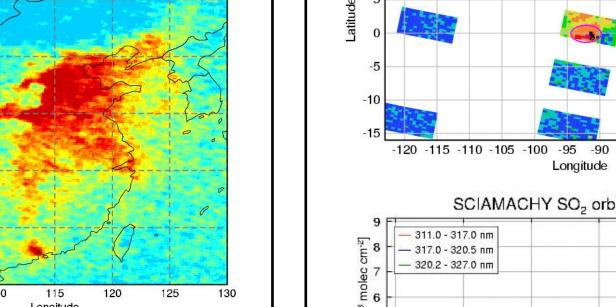


0.00	0.00	0.40	0.10	0.04	0.00
0.00	0.06	0.12	0.18	0.24	0.30

Analysis:

- DOAS fit 315 327 nm, daily ASM irradiance background
- normalization over reference sector (180 220°) volcanic airmass factor i.e. underestimation of BL pollution **Results:** signature of volcanic eruptions and degassing anthropogenic emissions (refineries, coal burning, smeltering) **Problems:** scatter in Southern Atlantic Anomaly (SAA) region interference by O_3

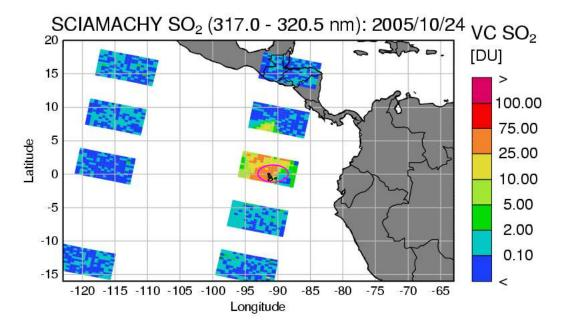




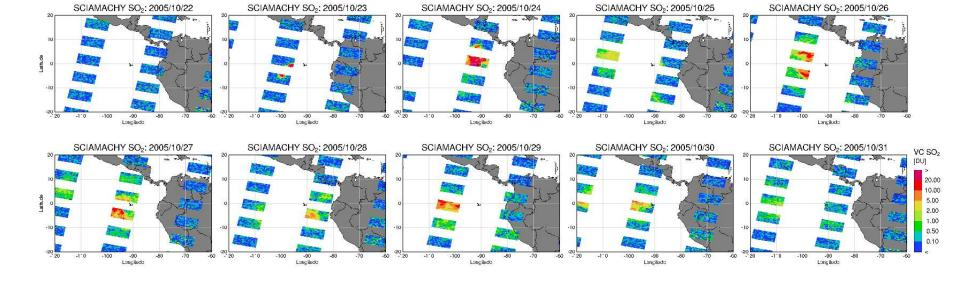
The Sierra Negra Eruption

5.00

2.00 0.10



SCIAMACHY SO₂ (320.2 - 327.0 nm): 2005

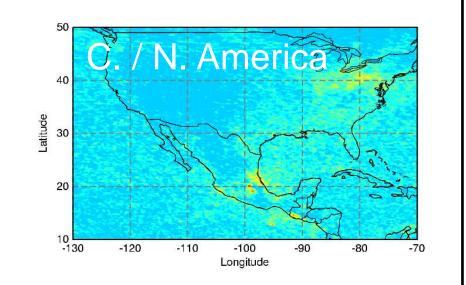


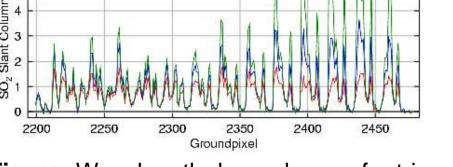
Observations

- Sierra Negra Volcano, Galapagos Islands
- large eruption on October 22nd, 2005
- largest SO₂ columns ever observed in the GOME / SCIAMACHY record
- more than 100 DU maximum column
- many scenes at least partially cloud contaminated

Analysis

• fit in standard fitting window (315 - 327 nm) fails as absorption structures have different depth at different wavelengths observed slant column depends strongly on wavelength





Longitude

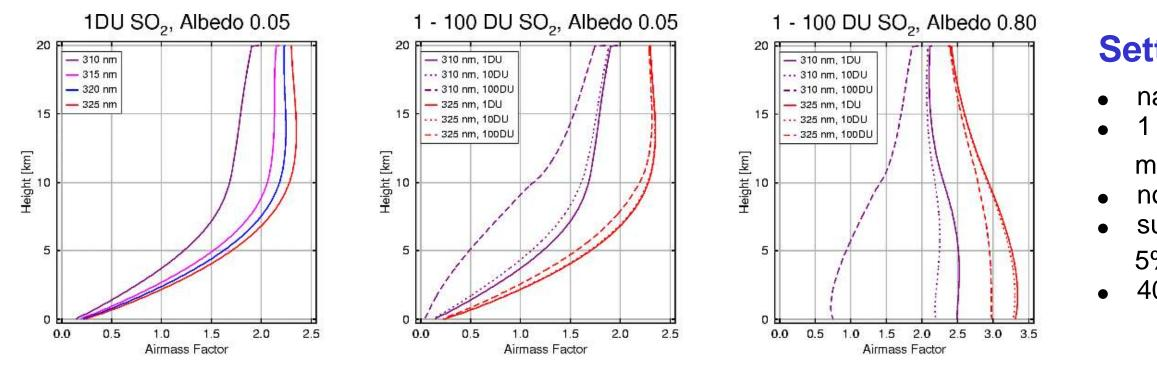
SCIAMACHY SO2 orbit 051024153

320.2 - 327.0 nm

Figure: Wavelength dependence of retrieved SO₂ columns. Note the missing plume in the upper plot

- region with largest SO_2 columns not resolved in UV fit
- from the observed ratio, one can estimate that a large fraction of the SO₂ was located below 5 km altitude

Measurement Sensitivity



- **Settings:**
- nadir viewing • 1 / 10 / 100 DU SO₂ well

mixed in lowest 10 km

no aerosols

surface albedo>

5% / 80% 40° SZA

- As result of the strong Rayleigh scattering in the UV, measurement sensitivity decreases strongly towards the surface over dark scenes.
- For the same reasons, sensitivity decreases towards the UV.
- For large column amounts of SO₂, absorption by SO₂ itself becomes important and the \bullet sensitivity decreases for the lower atmospheric layers.
- This effect is independent of surface albedo, although the absolute sensitivity is much ulletlarger over bright surfaces (or clouds).
- By looking at the ratio of SO₂ columns retrieved at different wavelengths, some

Conclusions

- SO₂ column retrieval from SCIAMACHY measurements is possible
- The resulting maps show a wealth of details on both volcanic eruptions and boundary layer pollution from coal burning, refineries and smeltering.
- The vertical sensitivity of the measurements depends critically on surface albedo.
- At very large SO₂ columns, penetration depth in the UV is strongly reduced, providing some profile information.
- The Sierra Negra eruption on October 22nd, 2005 produced the largest SO₂ signal measured so far by GOME and SCIAMACHY.
- The wavelength effect is clearly visible in the data withstrongly reduced columns in a fitting window shifted to the UV.
- Preliminary analysis of the data indicates that the bulk of the SO₂ was located below 5 km.
- For atmospheric applications, the lack of coverage in space and time by SCIAMACHY nadir measurements is the largest obstacle. This can be solved by using geostationary platforms.

Acknowledgements

SCIAMACHY raw radiances and irradiances have been provided by ESA/ ESRIN Parts of this project have been funded by the University of Bremen, the European Community under contract EVk2-2001-00370 (RETRO) and the ACCENT network.

Universität Bremen

Selected References

- H. Bovensmann, J. P. Burrows, M. Buchwitz, J. Frerick, S. Noël, V. V. Rozanov, K. V. Chance, and A. H. P. Goede, SCIAMACHY - Mission objectives and measurement modes, J. Atmos. Sci., 56, (2), 127-150, 1999.
- Eisinger, M., and J. P. Burrows, Tropospheric Sulfur Dioxide observed by the ERS-2 GOME Instrument, Geophys. Res. Lett., No. 25, pp. 4177-4180, 1998.
- Khokhar, M. F., C. Frankenberg, S. Beirle, S. Kühl, M. Van Roozendael, A. Richter, U. Platt and T. Wagner, Satellite Observations of Atmospheric SO₂ from Volcanic Eruptions during the Time Period of 1996 to 2002, Journal of Advances in Space Research, 36(5), 879-887, 10.1016/j.asr.2005.04.114, 2005
- Thomas, W., Erberteder, T., Ruppert, T., van Roozendael, M., Verdebout, J., Balis, D., Meleti, C. and Zerefos, C., On the Retrieval of Volcanic Sulfur Dioxide Emissions from GOME Backscatter Measurements, Journal of Atmospheric Chemistry, 50, 295–320, 2005.
- Afe, O. T., A. Richter, B. Sierk, F. Wittrock and J. P. Burrows, BrO Emission from Volcanoes a Survey using GOME and SCIAMACHY Measurements, Geophys. Res. Lett., 31, L24113,

see also: www.iup.physik.uni-bremen.de/doas